


Orienteering Event Safety Plan Bartlett Lake,

Bartlett Lake, Tonto National Forest, Arizona




Event Director		Cell:		
Cell Reception	Coverage maps indicate cell phone reception is 0 to 3 bar. 911 reception will require travel west on Bartlett Dam Road. Best to contact Sheriff Department at Bartlett Lake.			
Emergency Medical Service	Ambulance Police Fire Search	911 (reception is spotty and unreliable) Contact Sheriff at lake marina		
For Responders	Responders Event Location - Registration Table			
	Main Bartlett Lake dam boat ramp (Bartlett Marina), west side of Lake off Bartlett Lake Dam Road.			
Event Location (UTM)	440925.66, 3744477.17			
Event Location (Lat/Long)	33.838901, -111.638486 33°50'20.0"N 111°38'18.6"W			
Event Location (Directions)	 Travel east on East Cave Creek Road for 4.2 miles to the junction with Bartlett Dam Road. Turn right onto Bartlett Dam Road. Continue east on Bartlett Dam road for 13.4 miles to the main Bartlett Dam boat ramp. Follow signs to the orienteering event headquarters. We'll typically stage orienteering events from the northwest part of the main parking area. 			
Contacts				
Local Emergency Room Hospital	HonorHealth Scottsdale Thompson Peak Medical Center (480) 324-7000 7400 E Thompson Peak Pkwy, Scottsdale, AZ 85255	Approximately 30 miles Directions: see Attachment 1		
Park Ranger	Cave Creek Ranger Station (480) 595-3300 - non emergency 40202 N Cave Creek Rd, Scottsdale, AZ 85262			
Sheriff Department	Maricopa County Sheriff's Department Bartlett Lake (602) 876-1801 – non emergency E Bartlett Dam Rd, Rio Verde, AZ 85263Z	Within 500 feet of registration table Directions: see Attachment 2		
Fire Department	Apache Junction Fire District Station 261, (480) 982-4440 1135 W Superstition Blvd, Apache Junction, AZ			



Orienteering Event Safety Plan

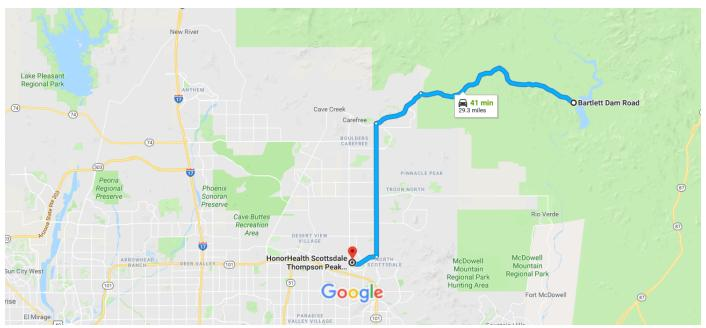
Bartlett Lake, Tonto National Forest, Arizona



Attachment 1 Map to Local Emergency Hospital

Google Maps

Bartlett Dam Rd, Arizona to HonorHealth Drive 29.3 miles, 41 min Scottsdale Thompson Peak Medical Center - - Emergency Room



Map data ©2018 Google 2 mi ____

Bartlett Dam Rd

Arizona

Take Bartlett Dam Rd and N Pima Rd to N Scottsdale Healthcare Dr in Scottsdale

			41 min (29.2 mi)
1	1.	Head northwest on Bartlett Dam Rd toward Srv Rd 459	
			13.3 mi
4	2.	Turn left onto N Cave Creek Rd	
			4.2 mi
4	3.	Turn left onto N Pima Rd	
_	4	Time sinks and E.Thamanan Dark Dlane	9.8 mi
L	4.	Turn right onto E Thompson Peak Pkwy	10.
			1.9 mi
Cont	tinue	e on N Scottsdale Healthcare Dr to your destination	
			1 min (492 ft)
L →	5.	Turn right onto N Scottsdale Healthcare Dr	
			171 ft
4	6.	Turn left	
			233 ft

1 of 2 4/9/18, 9:02 PM

Ļ	7.	Keep right	49 ft
4	8.	Sharp left Destination will be on the right	1510
			39 ft

HonorHealth Scottsdale Thompson Peak Medical Center - - Emergency Room

7400 E Thompson Peak Pkwy, Scottsdale, AZ 85255


These directions are for planning purposes only. You may find that construction projects, traffic, weather, or other events may cause conditions to differ from the map results, and you should plan your route accordingly. You must obey all signs or notices regarding your route

2 of 2 4/9/18, 9:02 PM



Orienteering Event Safety Plan

Bartlett Lake, Tonto National Forest, Arizona



Attachment 2 Map to Sheriff's Department

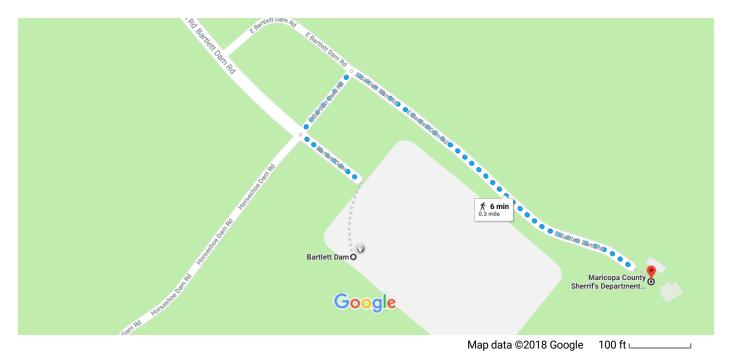
Google Maps

Bartlett Dam, Rio Verde, AZ 85263 to Maricopa County Sherrif's Department Bartlett Lake

Walk 0.3 mile, 6 min

236 ft

246 ft



Bartlett Dam

▲ Use caution—walking directions may not always reflect real-world conditions

Rio Verde, AZ 85263

1	1.	Head northwest	on Bartlett Dam	toward	Horseshoe	Dam	Rd
---	----	----------------	-----------------	--------	-----------	-----	----

2. Turn right onto E Bartlett Dam Rd

3. Turn right to stay on E Bartlett Dam Rd 0.2 mi

Maricopa County Sherrif's Department Bartlett Lake

E Bartlett Dam Rd, Rio Verde, AZ 85263

These directions are for planning purposes only. You may find that construction projects, traffic, weather, or other events may cause conditions to differ from the map results, and you should plan your route accordingly. You must obey all signs or notices regarding your route.

1 of 1 4/10/18, 7:47 PM